## Appendix B. Aerial radiotelemetry antenna deployments at sites in the main stem Columbia and Snake rivers, and in tributaries

These maps show approximate locations of aerial antenna that were used to monitor radio-tagged adult salmon and steelhead in the main stem Columbia and Snake rivers and in major tributaries. Not all sites were deployed in all years. Please see the database: **Receiver\_Deployments\_1996-2014** for annual details. **Appendix A** provides generalized maps of aerial and underwater antennas at FCRPS dams. **Appendices C-E** provide additional metadata, including photos, for some sites at dams, in the main stem rivers, and in tributaries.

Table B1. Summary of receivers deployed at Columbia and Snake River main stem locations other

than dams (black text) and in tributaries (blue text).

Receiver location	Receiver code	Appendix
Below Bonneville	BVR BVT CLZ LWR SAN TAN WAS WIL WLL	Figure B1
Bonneville reach	BMA BOG CLR CUR FTR HBL LWD LWU MRA MSP	Figure B2
	RCC SBL UPA VSP WHD WHU WNM 2HR 3HR 4HR	
	5HR 6HR 7HR EAG FMC HCK HDR HOO KLT KTR	
	LWS WHR WHS WIN WNU WSU	
The Dalles reach	ABL BBL CEL DSM WSM DES DSR OAK SHF	Figure B3
John Day reach	ALD IGN JDL PCK PSN PTL RVT SDL JDR RCK	Figure B4
	UMR	
McNary reach	HFL HFR SN1 SN2 1RZ CLH EAS NAC PSR RZA SNY	Figure B4
	TEA TNM TWD WWR YAK	
Ice Harbor reach	1CH 2CH BFL FHK WKR	Figure B5
L. Monumental reach	AYL DTC LFH PAL PLS TUC	Figure B5
Little Goose reach	SWL	Figure B5
Above Lower Granite	1WI 2WI DBR HBR HCD PLD SNR AMR AST CCR	Figure B5,
	CWR EON GRR IMR JCR LCR LCW LOC LSR MCR	Figure B7
	MFS NCR ORO PCR PRS SEL SFC SFS SNR TCR TOS	
	USR	
Rock Island reach	WEN	Figure B6
Rocky Reach reach	ENT	Figure B6
Wells reach	MET OKA	Figure B6

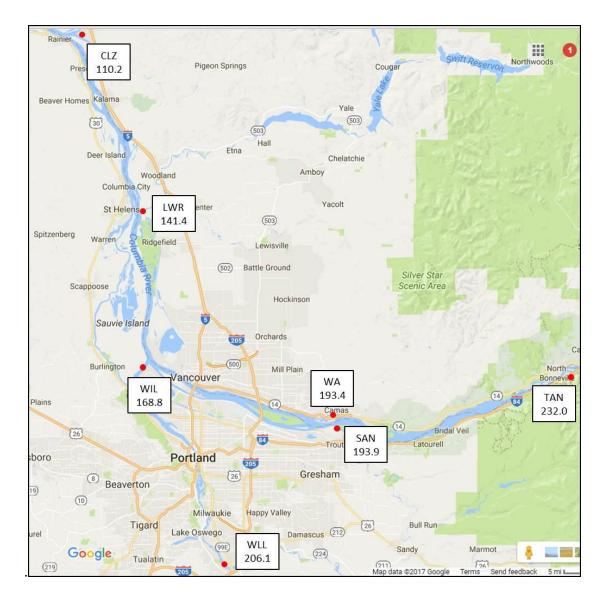


Figure B1. Aerial antennas in tributaries downstream from Bonneville Dam

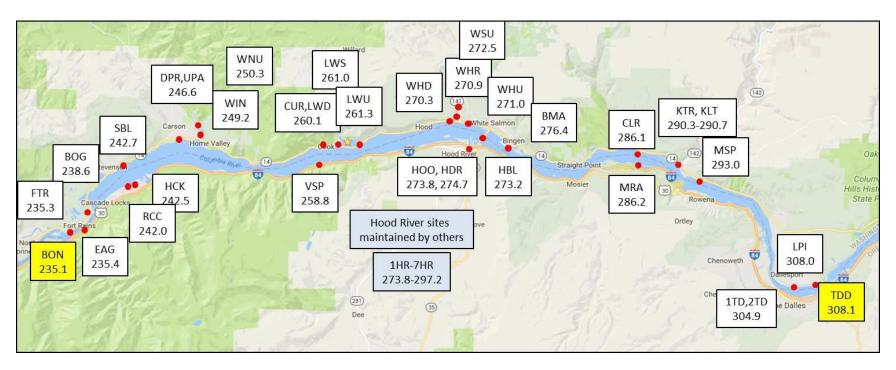


Figure B2. Aerial antennas in the Bonneville reservoir and in tributaries to the reservoir

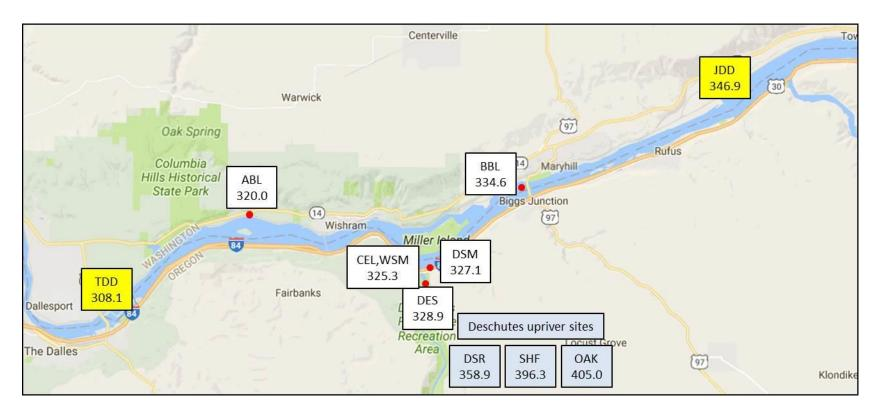


Figure B3. Aerial antennas in The Dalles reservoir and in the Deschutes River

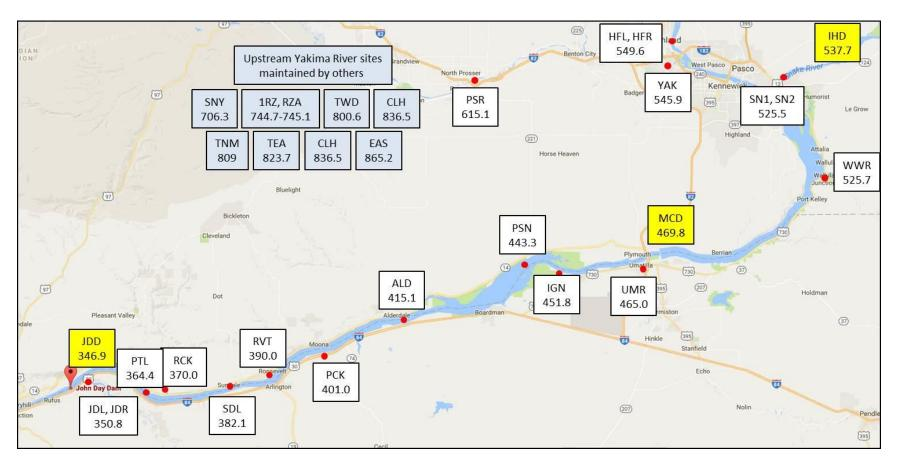


Figure B4. Aerial antennas in the John Day and McNary reservoirs, in tributaries to the reservoirs, and in the Hanford Reach

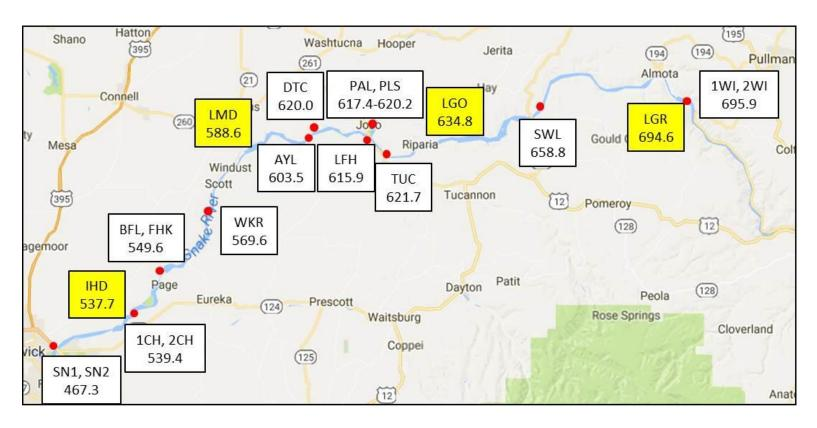


Figure B5. Aerial antennas in the lower Snake River, including tributaries, from the mouth to the Lower Granite Dam forebay



Figure B6. Aerial antennas in tributaries upstream from Priest Rapids Dam

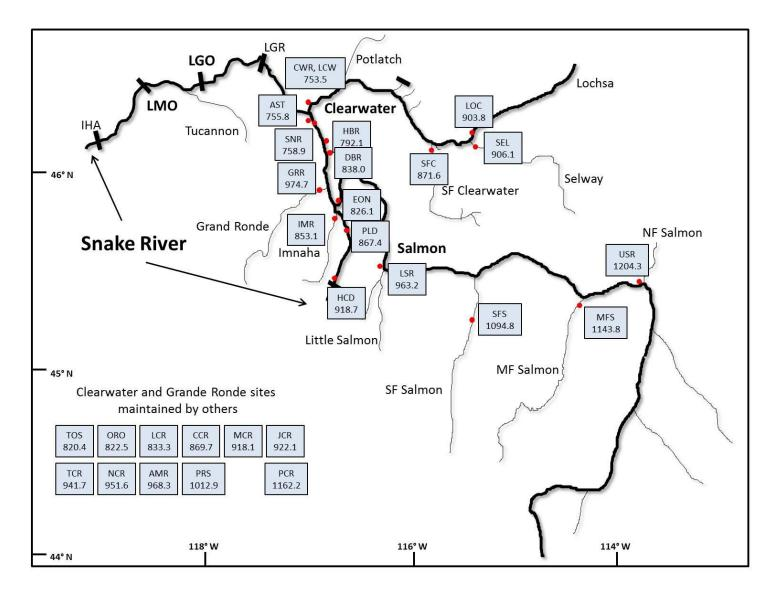


Figure B7. Aerial antennas in tributaries upstream from Lower Granite Dam